

Development Services Department

Building | GIS | Planning & Zoning

Special Event Permit

2024-04

All fees have been paid in full as required by this permit. This special event permit shall expire and be null and void at the conclusion of the event, if any conditions herein are breached, or if the permit is transferred to any other person, corporation, organization, or entity.

Event Information

Event Name:

Ragnar Road Wasatch Back

Event Type:

Relay Race

Event Date(s):

June 7, 2024

Promoting Entity:

Ragnar Events, LLC

Applicant:

Amber Sadlier

Phone:

435-630-1533

Email:

asadlier@runragnar.com

Approved by: Land/Use Authority

Conditions of Approval

- 1. All participants and volunteers shall comply with County Ordinance §8.40 governing special events.
- 2. Event organizers must comply with the information as submitted in the Special Event application.
- 3. Public safety will be handled by the Cache County Sherrif as outlined in the application. Applicant must work with Utah Highway Patrol for traffic control on any portions of the relay race that occurs on state roads.
- 4. Event organizers and runners must allow access for emergency vehicles as necessary.
- **5.** The event is scheduled inside of the wildfire season. If a wildfire occurs during the ecent, the event may be subject to road closures and evacuations.
- **6.** Applicant must coordinate with individual jurisdictions where the event crosses from unincorporated County into an incorporated municipality.
- 7. Applicant must place a sign displaying "Closed to Thru Traffic" or "Local Traffic Only" on South Canyon Road.

Agreement of Acceptance

As the applicant for the special event described above, I hereby agree to comply with all Federal, State, and County laws, ordinances, and regulations before, during and after the event. I further agree to indemnify and save harmless Cache County, its officers, agents, and employees from and against any and all claims resulting from the use of the premises by the Applicant, the Applicant's invitees, licensees, agents and employees. I agree to permit law enforcement personnel the free and unrestricted access to and upon the premises at all times during the event for all lawful and proper purposes not inconsistent with the intent of the permit.



Development Services Department

Building | GIS | Planning & Zoning

SEP 2024-04: Ragnar Road Wasatch Back, pg. 2

I understand and agree that this permit may be revoked upon breach of any of the conditions herein or at the discretion of the authorized officer. I understand that this permit is not transferable and agree not to transfer my permit to any person, corporation, organization or other entity.

In Accordance with Title 8 Section 8.40 of the Cache County Ordinance, I hereby submit and certify that the above information provided is accurate and complete to the best of my knowledge.

| Amber Sadlier | 03/27/2024 |
|------------------------|------------|
| Accepted by: Applicant | Date |



Aaron Thaxton <aaron.thaxton@cachecounty.gov>

Special Event Permits - June 2024 - Comments

6 messages

Aaron Thaxton <aaron.thaxton@cachecounty.gov>

Thu. Feb 15, 2024 at 10:32 AM

To: Jason Winn <jason.winn@cachecounty.gov>, Troy Fredrickson <troy.fredrickson@cachecounty.gov>, Reed Tanner <rtanner@cachesheriff.gov>, "ishelton@brhd.org" <jshelton@brhd.org>, Grant Koford <gkoford@brhd.org>, Jeremy Hudson <jeremy.hudson@cachecounty.gov>, Matt Phillips <matt.phillips@cachecounty.gov>, Stephen Nelson <stephen.nelson@cachecounty.gov> Cc: Angie Zetterquist <angie.zetterquist@cachecounty.gov>

Good Morning,

Attached are 2 applications for special events scheduled in June 2024, links to their websites are included:

- -Ragnar Road Wasatch Back Foot Race June 7th
- -Little Red Riding Hood Bike Race June 1st

These permits apply only to the portions of the events that occur in unincorporated county or on County facilities.

Please send your comments no later than Thursday, February 29th.

Let me know if you have any questions.

Thank you,

Aaron Thaxton

Permit Technician Cache County Development Services 435-755-1650 179 North Main Logan, UT 84321

2 attachments



Little Red Riding Hood Charity Race Permit.pdf 5065K



Ragnar Road Wasatch Back.pdf 913K

Jacqui Shelton <jshelton@brhd.org> To: Aaron Thaxton <aaron.thaxton@cachecounty.gov>

Thu, Feb 15, 2024 at 12:29 PM

Hello.

I'm currently working with Tim Shea to get the necessary permits for the Red Riding Hood event. Given how staggered and spread out the Ragnar event is, it does not require a Mass Gathering permit.

[Quoted text hidden]

Aaron Thaxton <aaron.thaxton@cachecounty.gov>

Fri, Mar 1, 2024 at 9:32 AM

To: Matt Phillips <matt.phillips@cachecounty.gov>

Cc: Jeremy Hudson <jeremy.hudson@cachecounty.gov>, Camden Gillins <camden.gillins@cachecounty.gov>

Hi Matt,

Just following up on this to see if Public Works has any comments for the LIttle Red and Ragnar Events.

Thanks!

[Quoted text hidden]

2 attachments



Little Red Riding Hood Charity Race Permit.pdf

5065K



913K

Camden Gillins <camden.gillins@cachecounty.gov>

Tue, Mar 5, 2024 at 3:29 PM

To: Aaron Thaxton <aaron.thaxton@cachecounty.gov>

Cc: Matt Phillips <matt.phillips@cachecounty.gov>, Jeremy Hudson <jeremy.hudson@cachecounty.gov>

Aaron,

I reviewed each application and spoke with Jeremy about the two requested events. We don't have any comments or issues on the Little Red Event. For the Ragnar, the only comment is that they need to provide a detailed traffic control plan for the road closure they are proposing. Let me know if you have any questions.

Thanks,

Camden Gillins, E.I.T.
Staff Engineer
Cache County
179 North Main St, Suite 305
Logan UT, 84321
435-755-1643
camden.gillins@cachecounty.gov

[Quoted text hidden]

Aaron Thaxton <aaron.thaxton@cachecounty.gov>
To: Camden Gillins <camden.gillins@cachecounty.gov>

Thu, Mar 21, 2024 at 8:16 AM

Cc: Matt Phillips <matt.phillips@cachecounty.gov>, Jeremy Hudson <jeremy.hudson@cachecounty.gov>

Good Morning all,

Attached is the traffic control plan that Ragnar Events sent me last night. The traffic control measures are highlighted more on page 3. Please review when you have a chance.

Thanks!

[Quoted text hidden]



Cache County Traffic Control Measures.pdf 265K

Camden Gillins <camden.gillins@cachecounty.gov> To: Aaron Thaxton <aaron.thaxton@cachecounty.gov>

Mon, Mar 25, 2024 at 9:20 AM

Aaron,

We will just want to specify on the road closure on South Canyon Road that the sign will need to say "Closed to Thru Traffic" or "Local Traffic Only".

Thanks,

Camden Gillins, E.I.T. **Staff Engineer** Cache County 179 North Main St, Suite 305 Logan UT, 84321 435-755-1643 camden.gillins@cachecounty.gov

[Quoted text hidden]

CACHE COUNTY FIRE DISTRICT



600 North 1020 East Hyrum, Utah 84319 (435) 755-1670

To: Angie Zetterquist From: Troy Fredrickson Ragnar Road Wasatch Back

02/15/2024

This event is inside of the wildfire season. It could be subjected to closures of roads and evacuation in the event of a wildfire.

In the past there has been a problem in other events where runners were not yielding to emergency vehicles when they were responding to an emergency.

I would advise that the runners and support vehicles be reminded to yield to emergency vehicles.

CACHE COUNTY FIRE DISTRICT



600 North 1020 East Hyrum, Utah 84319 (435) 755-1670

Rod Hammer Jason Winn Rod Kearl Craig Buttars Gordon Zillies Dave Erickson Fire Chief Deputy Chief Asst. Chief Fire Board Fire Board Fire Board



Development Services Department

Check #:

CC - 6153

Building | GIS | Planning & Zoning

Amount:

Application: Special Event Permit

Aaron T

Date Received:

2/12/2024

2024-04

\$75.00

| 2/12/2024 | Aaron 1 | 19403 | CC - 0133 | \$75.00 |
|---------------------|------------------------|--------------------|---|-----------------------|
| Event Informa | tion | | | |
| Event: Ragnar Ro | oad Wasatch Back | | Type: Running Relay | / |
| Dates with starting | g/ending times: June | 7, 2024 5:00 am | - 6:00 pm | |
| Agent/Contact | Information | | | |
| Agent/Contact: A | mber Sadlier | Ema | il: asadlier@runragnar.con | n |
| Phone: 435-630- | 1533 Mailing | Address: 5570 W | . 1730 S. Ste 1000, Salt | Lake City, UT 84104 |
| Name of Promotin | ng Entity: Ragnar Ev | vents, LLC | | |
| Acknowledgm | ent | | | |
| | | | nty Ordinance, I hereby subromplete to the best of my kno | • |
| | | A F | Amber Sadlier Applicant | 02/12/2024 Date |
| Development Serv | vices Office forty-fiv | ve (45) calendar o | ns must be submitted to days before an event is sch tion. Late applications shall | eduled to take place. |

Receipt #:

19465

Authority: Cache County has no authority to approve permits for events other than in the unincorporated area of Cache County. Permits issued by Cache County apply only to the unincorporated area of the county, and if an event crosses into a municipality within Cache County or across the county line, applicants should determine if a permit is necessary in the other jurisdiction.

applicant demonstrates that compliance with the 45 day deadline was impractical or impossible due to the nature of the event. A special event permit application may be approved and a permit issued to the

applicant by the Director upon approval by all the agencies specified in Section 8.40.40.

Right to Deny: Cache County reserves the right to deny permit applications for proposed special events which may pose, or have posed a significant danger or threat to the public health, welfare or safety, or which may result in unreasonable inconvenience or cost to the public. In the event the application is denied, the applicant may appeal to the Cache County Executive.

Application Checklist

| A co | omp | plete application must include the following unless specified otherwise: |
|------------|-----|--|
| 1) | | Completed application form and application fee (\$75 – no refunds) submitted 45 days prior to event. Additional fees for services provided by the Sheriff's Office, emergency services, or others may apply. |
| 2) | | Proposed location, including a plat or map of the proposed area to be used, including any barricade, street route plans or perimeter/security fencing. |
| 3) | | Total number of participants: Estimate must include event staff, participants, and spectators. |
| 4) | | Public health plans, including plans for culinary water supplies, solid waste collections and disposal, and waste water (toilet facilities). |
| 5) | | Proof of insurance in conformance with the County Ordinance 8.40.050(F) minimums: \$1,000,000 each occurrence, \$2,000,000 general aggregate, and \$100,000 property damage. |
| 6) | | Fire prevention and emergency medical services plans. |
| 7) | | Security plans and/or law enforcement response. |
| 8) | | Admission fee, donation, or other consideration to be charged or requested. |
| 9) | | Plans for parking |
| 10) | | If the event will be held on private property, a current taxation certification for that property. |
| 11) | | Further information may be required by staff, other departments and agencies, and/or the Board/Committee/Council that reviews the application based on the proposed event. |

Project Review Process

- The applicant is encouraged to meet with staff prior to the deadline date to discuss the project and ensure that the information submitted is sufficient to provide a complete review of the project.
- After the application is accepted, information packets are sent to various departments, agencies, and affected municipalities that provide comments and/or approval for the proposed event to the Director of Development Services.
- In some instances a pre-event meeting may be held with planning staff and representatives from the departments and agencies that provide comments on the project review. Any issues present on a project will be discussed with the appropriate department or agency.
- A draft permit is made available to the reviewing agencies, affected municipalities, staff, and the applicant.
- Following agency/department review and approval, and correction of any outstanding concerns/issues, the permit can be issued.

CERTIFICATE OF INSURANCE

PRINT DATE: 11/7/2023

CERTIFICATE NUMBER: 202311071014056

INSURERS AFFORDING COVERAGE:

AGENCY:

Edgewood Partners Insurance Center 5909 Peachtree Dunwoody Road, Suite 800 Atlanta, GA 30328 678-324-3300 (Phone), 678-324-3303 (Fax)

THIS CERTIFICATE IS ISSUED AS A MATTER OF INFORMATION ONLY AND CONFERS NO RIGHTS UPON THE CERTIFICATE HOLDER. THIS CERTIFICATE DOES NOT AMEND, EXTEND OR ALTER THE COVERAGE AFFORDED BY THE POLICIES BELOW.

NAMED INSURED:

USA Track & Field, Inc. 130 East Washington Street, Suite 800 Indianapolis IN 46204

Ragnar Events

INSURER A: Accredited Surety and Casualty Company, Inc. NAIC# 26379 INSURER B: Allied World National Assurance Company NAIC# 19489

EVENT INFORMATION:

Ragnar Wasatch Back 2024 (6/7/2024 - 6/8/2024)

POLICY/COVERAGE INFORMATION:

THE POLICIES OF INSURANCE LISTED BELOW HAVE BEEN ISSUED TO THE INSURED NAMED ABOVE FOR THE POLICY PERIOD INDICATED. NOTWITHSTANDING ANY REQUIREMENT, TERM OR CONDITION OF ANY CONTRACT OR OTHER DOCUMENT WITH RESPECT TO WHICH THIS CERTIFICATE MAY BE ISSUED OR MAY PERTAIN, THE INSURANCE AFFORDED BY THE POLICIES DESCRIBED HEREIN IS SUBJECT TO ALL THE TERMS, EXCLUSIONS AND CONDITIONS OF SUCH POLICIES. AGGREGATE LIMITS SHOWN MAY HAVE BEEN REDUCED BY PAID CLAIMS.

| INS | TYPE OF INSURANCE: | POLICY NUMBER(S): | EFFECTIVE: | EXPIRES: | LIMITS: | |
|-----|-------------------------------|-------------------------|-----------------------|-----------------------|---------------------------------------|-------------|
| Α | GENERAL LIABILITY | | - | | | |
| | X Occurrence | 1-TRE-IN-17-01338542-01 | 11/1/2023 12:01 AM | 11/1/2024 12:01 AM | GENERAL AGGREGATE (Per Event) | \$4,000,000 |
| | X Participant Legal Liability | | | | EACH OCCURRENCE | \$2,000,000 |
| | | | | | DAMAGE TO RENTED PREMISES (Each Occ.) | \$2,000,000 |
| | | | | | MEDICAL EXPENSE (Any one person) | EXCLUDED |
| | | | | | PERSONAL & ADV INJURY | \$2,000,000 |
| | | | | | PRODUCTS-COMP/OP AGG | \$2,000,000 |
| Α | UMBRELLA/EXCESS LIABILITY | ı | | | | |
| | X Occurrence | 1-TRE-IN-17-01338543-01 | 11/1/2023 12:01 AM | 11/1/2024 12:01 AM | EACH OCCURRENCE | \$3,000,000 |
| | | | 12.017111 | 12.017(11) | AGGREGATE | \$3,000,000 |
| В | OTHER | 1 | 1 | | I | |
| | X EXCESS LIABILITY | 0313-1301 | 11/1/2023 12:01 AM | 11/1/2024 12:01 AM | EACH OCCURRENCE | \$7,000,000 |
| | | | .2.5 | | AGGREGATE | \$7,000,000 |

DESCRIPTION OF OPERATIONS/LOCATIONS/VEHICLES/EXCLUSIONS ADDED BY ENDORSEMENT/SPECIAL PROVISIONS:

Coverage applies to USA Track & Field sanctioned events and registered practices, including any directly related activities, such as event set-up and tear-down, participant check-in and award ceremonies.

The certificate holder is an additional insured per the following endorsement: Blanket Additional Insured (RSCG 03 03)

The General Liability policy is primary and non-contributory with respect to the negligence of the Named Insureds (Form CG 20 01)

The General Liability policy contains a blanket Waiver of Subrogation as required by contract per Waiver of Transfer of Rights of Recovery Against Others (Form CG 24 04).

Excess policy follows form of underlying General Liability.

| CERTIFICATE HOLDER: | NOTICE OF CANCELLATION: |
|--------------------------------|--|
| Cache County 179 North Main | Should any of the above described policies be cancelled before the expiration date thereof, notice will be delivered in accordance with the policy provisions. |
| Logan UT 84321 | AUTHORIZED REPRESENTATIVE: |
| | 2m |



Special Event Information-Ragnar Road Wasatch Back 2024

Event Information

The Ragnar Relay is a 200-mile-long distance running relay race proposed to start in Logan on June 7th, 2024 and end at Brighton Ski Resort June 8, 2024. Teams will conquer one of the most rewarding races in the Ragnar Series as they make their way through stunningly green mountains and postcard worthy countryside during their 200-mile adventure!

We anticipate 300 teams of 6-12 individuals in 2 vehicles per team ("Ultra" teams have six participants and one vehicle), therefore we expect less than 3,500 participants with 300 or less runners spread over 30-50 miles of course at any given time. Teams take turns running relay style to complete the course, picking up a runner and dropping off the next runner at each of the 36 exchange points along the course.

Parking/Traffic Flow:

- Ragnar teams start in waves staggered from 5:00 am 1:30 pm to spread participants along the course, allowing about an 8-10-hour time frame to pass through communities.
- Throughout most of the race, you can expect only 50-70 vehicles onsite. We anticipate less than
- Each team is responsible for providing two support vehicles, with six runners in each vehicle. The first vehicle will drop off the first runner at the start, and then proceed to the first exchange point. At the first exchange, the vehicle will drop off the second runner and pick up the first runner when that runner's leg is complete. Teams will repeat this pattern for six legs until they hand off to their second vehicle. This leapfrogging pattern will continue all the way to the finish line.

Race Personnel Onsite:

• Ragnar will have an exchange manager present during the entire race and 3-5 volunteers. Additionally, Ragnar staff will be present throughout the event to ensure everything is running smoothly.

Sanitation and Garbage Disposal:

• Ragnar will provide portable toilets and manage all trash cleanup at exchanges.

Safety, Emergencies, and First Aid

Runner safety is of foremost concern. Before a team can begin the race, they must go through a safety gear check and training. All runners sign waivers acknowledging that the course includes areas where there may be traffic congestion and that they must obey race rules, which require observance of all applicable traffic rules and regulations.

Runners and community residents can notify Ragnar through the Ragnar Race Command number, 661-RAGNAR-1 (661-724-6271) with any concerns of problems along the course. Medical personnel are provided at each Major Exchange point, or approximately every 25-35 miles of the course. If a runner encounters a first aid issue at a minor exchange, they are directed





to proceed to the closest major exchange to be treated. In the event of an emergency, runners are directed to contact 911 and then notify Ragnar staff.

Volunteers

Exchanges are staffed by a combination of team required volunteers and community groups and charities. Groups and charities are given a donation for providing volunteers to manage exchange logistics such as parking, exchange chute details, team tracking and general runner directions. Volunteers are trained on site by a Ragnar staff member and released by a staff member once the last runner has come through.

Community Impact

Communities directly benefit economically from money spent by participants for food, lodging and other services. Additionally, Ragnar partners with regionally based charities and groups for each event to encompass an even more positive impact on the local communities.

These overnight relays benefit both participants and the communities where they are presented. Participants have been unfailingly enthusiastic about their experiences and there are always a wide variety of human-interest stories associated with these events. These range from the experienced runner finding special meaning through participation in a running event as a member of a team, to the first-time runner who participates at the urging of a friend and discovers previously unknown abilities and a love for running; to families, businesses, old friends and other groups who enhance their relationships as they individually and collectively test their limits; to teams who simply run for a cause, whether in honor of a deceased friend or relative, or to raise money for local charities or another charity of special importance to the team.

Insurance

We are sanctioned under USA Track and Field. If you would like a Certificate of Liability Insurance for \$1 Million in coverage, we are happy to provide that upon request. Please inform us what entity to have listed on that certificate.

Organization Information

The event is sponsored and managed by Ragnar Events LLC. Ragnar Events presented its first event, the Ragnar Relay Wasatch Back, in Utah in 2004. To date, Ragnar has over 50 events worldwide and is the largest series of overnight relays in the world. For more information, see www.runragnar.com

runragnar.com

Event organizer:

Amber Sadlier | Senior Race Director Ragnar Relay Series | Ragnar Events, LLC 5570 W. 1730 S. Suite 1000 | Salt Lake City, UT 84101 C. 435-630-1533 asadlier@runragnar.com | www.runragnar.com

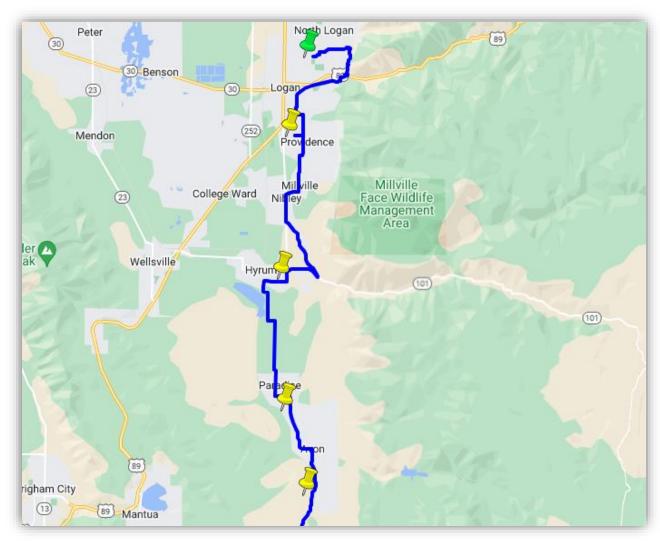




Ragnar Road Wasatch Back in Cache County

- Teams will start at Utah State University between the hours of 5:00 am and 1:30 pm.
- Waves of 20 or less will take off every 15-30 minutes to run on road shoulders and sidewalks single file.
- 245 teams (245 individual runners) expected on course, spread out over 8-10 hours
- Road closure requested at the intersection on E Canyon Road and 800 East in Paradise for local traffic Ragnar vehicles would still access southbound over Avon pass.
- Toilets at each exchange point provided and serviced by United Site Services
- Parking for participants at each exchange point. No public parking requested.
- Race director will work with police on additional traffic control requests and needs.
- Towns and exchange points pending approval.

Route overview





Leg 1 notes (listed on app and website)

Start line located in the parking lot of USU football stadium.

Ragnar will provide 1 water station on this leg. In an effort to be more sustainable these water stations will not have cups. Please carry a water bottle.

Leg 1 runner turn by turn directions

- 0.0 Depart Start Line heading northeast through parking lot and onto 1400 N.
- 0.4 Right to run on the sidewalk with traffic on 1400 N. Road veers left and becomes 1500 N.
- 1.5 At rotary, take the second exit on Mountain View Ln. Continue straight when the road ends, follow foot path from road towards Bonneville Shoreline Trail.
- 1.7 Right on Bonneville Shoreline Trail.
- 2.7 At fork in trail, stay right to follow the main trail downhill past two water tanks on your right, crossing Canal Bridge, to the US-89 tunnel crossing.
- 3.0 Upon exiting tunnel under US-89 take a right to run on the road shoulder on Canyon road you will cross Canyon Road when the sidewalk ends, and continue west against traffic
- 5.1 Left to run on the sidewalk against traffic on 400 East
- 5.6 Right to run on the sidewalk against traffic on 300 South
- 5.7 Left to cross 300 S and run on the sidewalk with traffic on 400 E/South County Road
- 6.0 Left to run on the sidewalk against traffic on 600 South
- 6.3 Right to cross 600 S and run on the sidewalk against traffic on 600 East
- 7.1 Right to run on the sidewalk against traffic on 100 North
- 7.4 Arrive at Exchange 1 Spring Creek Middle School

Leg 1 support vehicle turn by turn directions

- 0.0 Depart USU track/stadium parking left on 800 East
- 0.2 Right on 1000 North
- 0.5 Left on 600 East
- 1.2 Left onto Highway 89 towards Logan Canyon
- 2.9 Right onto Canyon Road and rejoin runner's path

Follow runner path from here to Exchange 1 – Spring Creek Middle School

Leg 2 notes (listed on app and website)

This leg is run on sidewalks and road shoulders. Be mindful of traffic and love the locals by keeping noise to a minimum during nighttime hours.

Teams may support when safe and legal. Pull completely off the road and do not block traffic or driveways.

Leg 2 runner turn by turn directions

Depart Spring Creek Middle School running east on

- 0.3 Right to run against traffic on 100 West
- 1.1 Right to run against traffic on 500 South





- 1.2 Left to run against traffic on 200 West
- 2.6 Right to run against traffic on 200 South
- 3.2 Left to run on against traffic on Nibley Road
- 4.6 Right to run against traffic on Hollow Road
- 6.8 Cross Blacksmith Fork Canyon Road with police assistance and take a right to run against traffic on Blacksmith Fork Canyon Road
- 8.2 Left to run on the sidewalk against traffic on 800 East
- 8.4 Arrive at Exchange 2 Mountain Crest High School

Leg 3 notes (listed on app and website)

This leg is run on sidewalks and road shoulders. Be mindful of traffic and love the locals by keeping noise to a minimum during nighttime hours.

Teams may support when safe and legal. Pull completely off the road and do not block traffic or driveways.

Leg 3 runner turn by turn directions

Depart Mountain Crest High School running south toward E 300 South

- 0.1 Right to cross E 300 South with police assistance and run west on the sidewalk against traffic
- 1.0 Left to stay against traffic on S 200 East
- 1.4 Left to stay against traffic on E 600 South
- 1.6 Right to stay against traffic on S 600 West
- 2.7 Left to stay against traffic on W 7000 South
- 3.0 Right to stay against traffic on S 400 West
- 4.9 Left to stay against traffic on 8600 South
- 5.0 Right to stay against traffic on S 300 West
- 6.0 Left to stay against traffic on W 9300 South
- 6.6 Right to stay against traffic on S 100 East
- 7.1 Arrive at Exchange 3 Paradise Park

Leg 4 notes (listed on app and website)

There will be a Road Closed sign for local traffic at the intersection of E Canyon Road and S 800 East. This closure is for the race and Ragnar Vans are allowed through the closure. REMEMBER. ONLY VAN 1 IS ALLOWED OVER AVON PASS.

runragnar.com

Leg 4 runner turn by turn directions

Depart Paradise Park running south against traffic on 100 East

- 1.6 100 East veers left and becomes 1100 South
- 2.1 Right to stay against traffic on 800 E/ Canyon Road
- 3.9 Arrive at Exchange 4 800 East Field

Leg 5 notes (listed on app and website)







This leg is run on a dirt road. Support vehicles should drive slow to avoid dusting runners. Exchange 5 is a choose your own exchange and runners can exchange anywhere between 7.4 – 8.4 miles into leg 5

Leg 5 runner turn by turn directions

Depart Exchange 4 running south against traffic on 800 East – 800 East becomes Canyon Road 7.4 – Arrive at Choose Your Own Exchange 5. Exchange anywhere between 7.4 and 8.4 miles.

Ragnar Wasatch Back Signage Plan

- Along the course there will be course signs that communicate to the runners which direction to go, on what side of the road to run, which exchange they are at, etc.
- Directional signs are only placed at change of direction intersections.
- Signs are 42" High, 18" Wide, .25" Thick and are made of corrugated plastic. Each sign will be secured to a delineator post barricade.



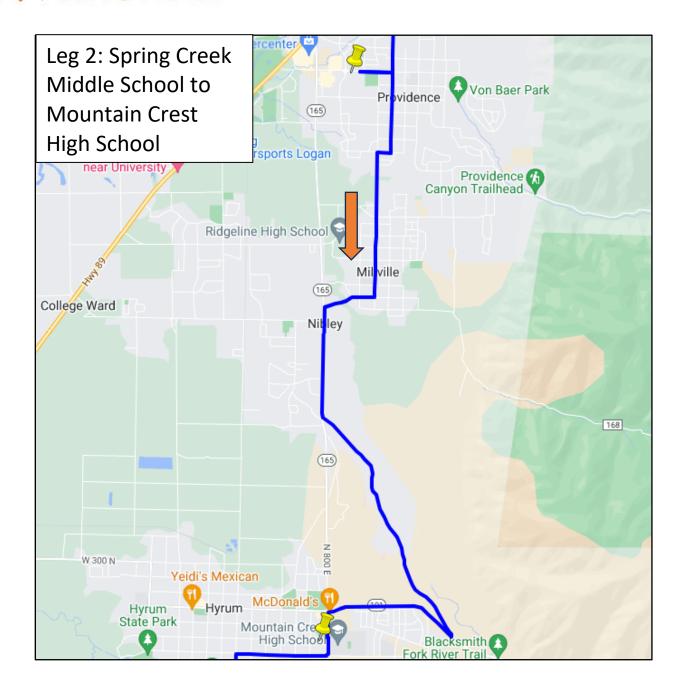


FRAGNAR

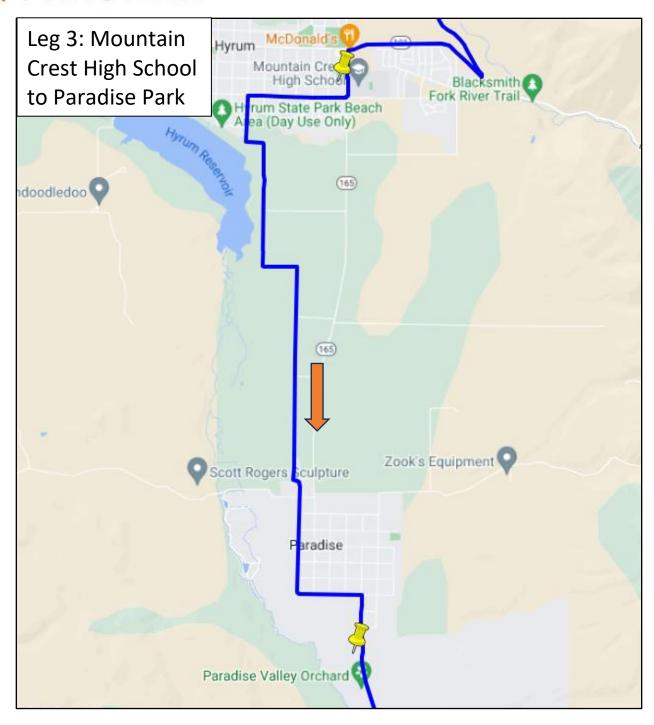
Ragnar Wasatch Back Leg Maps



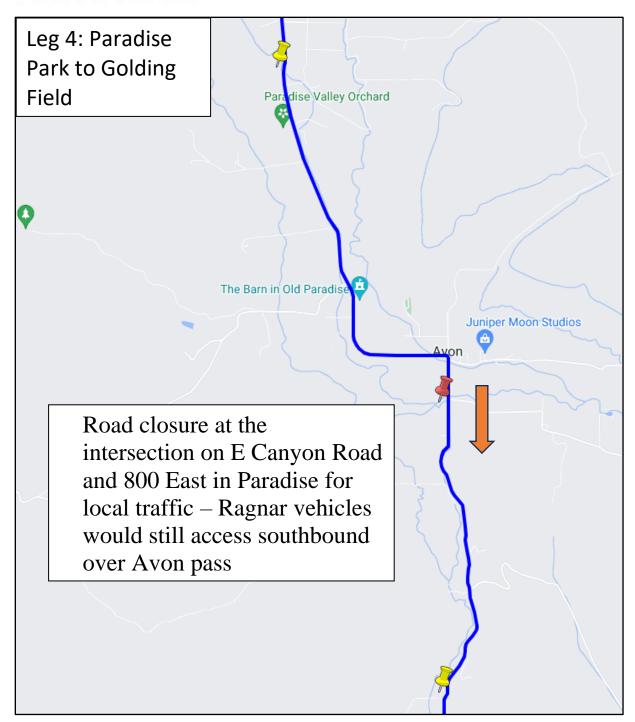
FIX RAGNAR



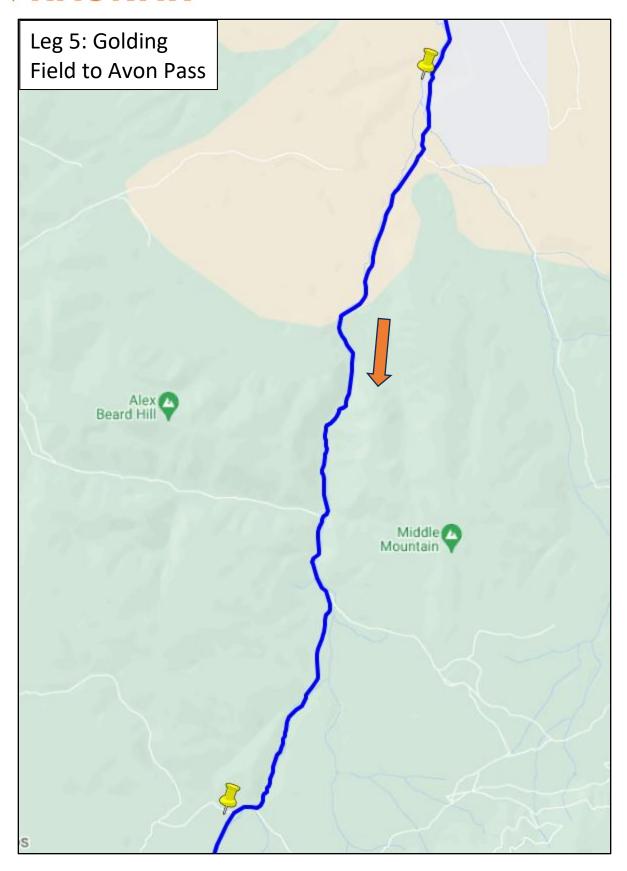
FIX RAGNAR



FRAGNAR



FRAGNAR





Special Event Information-Ragnar Road Wasatch Back 2024

Event Information

The Ragnar Relay is a 200-mile-long distance running relay race proposed to start in Logan on June 7th, 2024 and end at Brighton Ski Resort June 8, 2024. Teams will conquer one of the most rewarding races in the Ragnar Series as they make their way through stunningly green mountains and postcard worthy countryside during their 200-mile adventure!

We anticipate 220 teams of 6-12 individuals in 2 vehicles per team ("Ultra" teams have six participants and one vehicle), therefore we expect less than 2,500 participants with 220 or less runners spread over 30-50 miles of course at any given time. Teams take turns running relay style to complete the course, picking up a runner and dropping off the next runner at each of the 36 exchange points along the course.

Parking/Traffic Flow:

- Ragnar teams start in waves staggered from 5:00 am 1:00 pm to spread participants along the course, allowing about an 8-10-hour time frame to pass through communities.
- Throughout most of the race, you can expect only 50-70 vehicles onsite. We anticipate less than
- Each team is responsible for providing two support vehicles, with six runners in each vehicle. The first vehicle will drop off the first runner at the start, and then proceed to the first exchange point. At the first exchange, the vehicle will drop off the second runner and pick up the first runner when that runner's leg is complete. Teams will repeat this pattern for six legs until they hand off to their second vehicle. This leapfrogging pattern will continue all the way to the finish line.

Race Personnel Onsite:

• Ragnar will have an exchange manager present during the entire race and 3-5 volunteers. Additionally, Ragnar staff will be present throughout the event to ensure everything is running smoothly.

Sanitation and Garbage Disposal:

• Ragnar will provide portable toilets and manage all trash cleanup at exchanges.

Safety, Emergencies, and First Aid

Runner safety is of foremost concern. Before a team can begin the race, they must go through a safety gear check and training. All runners sign waivers acknowledging that the course includes areas where there may be traffic congestion and that they must obey race rules, which require observance of all applicable traffic rules and regulations.

Runners and community residents can notify Ragnar through the Ragnar Race Command number, 661-RAGNAR-1 (661-724-6271) with any concerns of problems along the course. Medical personnel are provided at each Major Exchange point, or approximately every 25-35 miles of the course. If a runner encounters a first aid issue at a minor exchange, they are directed to proceed to the closest major exchange to be treated. In the event of an emergency, runners are directed to contact 911 and then notify Ragnar staff.





Volunteers

Exchanges are staffed by a combination of team required volunteers and community groups and charities. Groups and charities are given a donation for providing volunteers to manage exchange logistics such as parking, exchange chute details, team tracking and general runner directions. Volunteers are trained on site by a Ragnar staff member and released by a staff member once the last runner has come through.

Community Impact

Communities directly benefit economically from money spent by participants for food, lodging and other services. Additionally, Ragnar partners with regionally based charities and groups for each event to encompass an even more positive impact on the local communities.

These overnight relays benefit both participants and the communities where they are presented. Participants have been unfailingly enthusiastic about their experiences and there are always a wide variety of human-interest stories associated with these events. These range from the experienced runner finding special meaning through participation in a running event as a member of a team, to the first-time runner who participates at the urging of a friend and discovers previously unknown abilities and a love for running; to families, businesses, old friends and other groups who enhance their relationships as they individually and collectively test their limits; to teams who simply run for a cause, whether in honor of a deceased friend or relative, or to raise money for local charities or another charity of special importance to the team.

Insurance

We are sanctioned under USA Track and Field. If you would like a Certificate of Liability Insurance for \$1 Million in coverage, we are happy to provide that upon request. Please inform us what entity to have listed on that certificate.

Organization Information

The event is sponsored and managed by Ragnar Events LLC. Ragnar Events presented its first event, the Ragnar Relay Wasatch Back, in Utah in 2004. To date, Ragnar has over 50 events worldwide and is the largest series of overnight relays in the world. For more information, see www.runragnar.com

Event organizer:
Amber Sadlier | Senior Race Director
Ragnar Relay Series | Ragnar Events, LLC
5570 W. 1730 S. Suite 1000 | Salt Lake City, UT 84101
C. 435-630-1533
asadlier@runragnar.com | www.runragnar.com



Traffic Control Measures:

- All runners will be on sidewalks or road shoulders. Team vehicles will drive directly to permitted exchange locations listed on route maps.
- Ragnar will work with Cache County to solidify number of police officers and locations on the route.

EVENT TIMELINE

| | TIMELINE IN CACHE COUNTY | | | | | | |
|----------|--------------------------|--------------|--------------|-----------|----------------|-----------|--|
| Exchange | Set Up | First Runner | Peak Vans At | Peak Time | Last Runner | Tear Down | |
| | | Arrival Time | Exchange | | Departure Time | | |
| 1 | 4:00 AM | 6:15 Am | 61 | 6:45 AM | 2:30 PM | 3:00 PM | |
| 2 | 5:00 AM | 7:45 AM | 67 | 8:35 AM | 3:30 PM | 4:30 PM | |
| 3 | 6:00 AM | 9:10 AM | 59 | 10:05 AM | 4:30 PM | 5:00 PM | |
| 4 | 7:30 AM | 9:50 AM | 41 | 11:10 AM | 4:50 PM | 5:30 PM | |
| 5 | 8:00 AM | 11:20 AM | 75 | 12:30 PM | 5:50 PM | 6:30 PM | |

| | RAGNAR RELAY WASATCH BACK - CACHE COUNTY - POLICE OFFICER LIST | | | | | | | |
|---|--|---------------------------------|--------------|--------|-------------------|--|--|--|
| # | | LOCATION | JURISDICTION | Date | Time | | | |
| | | Intersection of 1200 E and | Logan City | | | | | |
| 1 | Leg 1 | 1400 N Logan | Police | June 7 | 4:45 AM – 1:45 PM | | | |
| | | Intersection of 1500 N and | Logan City | | | | | |
| 2 | Leg 1 | 1600 E in Logan | Police | June 7 | 4:45 AM – 2:00 PM | | | |
| | Leg 1 and 2 | Intersection of 100 N and 100 | Cache County | | | | | |
| 3 | crossing | W in Providence | Sheriff | June 7 | 5:30 AM – 3:00 PM | | | |
| | | S Hollow Road at Blacksmith | Cache County | | | | | |
| 4 | Leg 2 | Fork Canyon | Sheriff | June 7 | 6:30 AM – 4:00 PM | | | |
| | | Intersection of 300 S and 800 | Cache County | | | | | |
| 5 | Leg 3 | E (Rte 165) in Hyrum | Sheriff | June 7 | 6:45 AM – 4:30 PM | | | |
| | | Floating officer on 800 E (Avon | | | | | | |
| | | Pass Road) at S Canyon Rd | Cache County | | | | | |
| 6 | Leg 4 | road closure, Paradise | Sheriff | June 7 | 9:30 AM – 7:00 PM | | | |

| | Road Closure in Cache County | | | | | |
|-----|-----------------------------------|---------------------------------|-----------|--------------------|--|--|
| Leg | Leg Location Details Time Contact | | | | | |
| | 800 E (Avon Pass | Only southbound Ragnar vehicles | | Utah Barricade | | |
| 4 | Road) at S | and runners allowed on South | 8:00 AM - | Ernesto Montanares | | |
| | Canyon Rd road | Canyon Rd (Avon Pass Road) | 6:30 PM | 801-214-5413 | | |

runragnar.com